
United States Department of the Interior National Park Service

### National Register of Historic Places Inventory—Nomination Form



Continuation sheet	Item number	all		Page	28	
TEXAS HISTORIC SITES INVENTO	DRY FORM - TEXAS HIS	TORICAL (	COMMISSION	(rev.8-82)		
1. County Williamson	WM 5. USGS Quad No	3097-	-313	Site No.	663	, Phot
	GE UTM Sector_	626-3389	9	_ 0.10 110.		27
City/Rural Georgetown 2. Name John Leavell House	6. Date: Factual			Est.	1890	
Address 803 College	7. Architect/Builde	r				
3. Owner Randall C. Allen Address Same, Georgetown, 78626  4. Block/lot Clamp/Blk A/Lot porthwes		Co	ontractor			
3. Owner Randall C. Allen	8. Style/Type	Queen A	nne			
Address Same, Georgetown, 78626	9. Original Use	resid	ential		3 /	
4. DIOCKILOT	TOT HET LESCHI OSE -	TESTA	CHLICA			
10. Description	od-frame dwelling	with mo	dified L p	lan; ex	terior	
walls with weatherboard sidin						
exposed rafter ends; front el						
with corbeled caps; wood-sash	double-hung winds	ows with	4/4 light	s; sing	le-door	
11. Present Condition fair-work in prog	ress				1	
12. Significance Primary areas of sign						
				Uama	of	
prominent individual. A good						
prominent individual. A good wealthy, late nineteenth-cent	ury entrepreneur,	John Le	avell, who	operat	ed a	
prominent individual. A good wealthy, late nineteenth-cent  13. Relationship to Site: Moved Date	ury entrepreneur, or Original Site	John Le	avell, who	operat	ed a	rhood
prominent individual. A good wealthy, late nineteenth-cent  13. Relationship to Site: Moved Date east of CBD: located northeas	or Original Site	John Le x (describe	avell, who e) <u>reside</u> etown High	operatential n	ed a eighbor	rhood
prominent individual. A good wealthy, late nineteenth-cent  13. Relationship to Site: Moved Date east of CBD: located northeas	or Original Site	John Le x (describe	avell, who e) <u>reside</u> etown High	operatential n	ed a eighbor	rhood
prominent individual. A good wealthy, late nineteenth-cent  13. Relationship to Site: Moved Date	or Original Site	John Le x (describe	avell, who e) <u>reside</u> etown High	operatential n	ed a eighbor	rhood
prominent individual. A good wealthy, late nineteenth-cent  13. Relationship to Site: Moved Date east of CBD; located northeas  14. Bibliography Tax rolls, Georgetown Historical Society files, Sca	or Original Site	John Le x (describe	avell, who reside etown High	operate	ed a eighbor	rhood
prominent individual. A good wealthy, late nineteenth-cent  13. Relationship to Site: Moved Date	or Original Site of grounds to o  15. Informant orbrough Recorder	John Le x(describe ld Georg	avell, who reside etown High or/HHM PHOTO DATA	operate School	ed a leighbor	rhood 1984
prominent individual. A good wealthy, late nineteenth-cent  13. Relationship to Site: Moved Date  east of CBD; located northeas  14. Bibliography	or Original Site of grounds to of 15. Informant urbrough Recorder  B&W 4×5s	John Le x(describe ld Georg A. Tayl	avell, who reside etown High	operate School	ed a leighbor	rhood 1984
prominent individual. A good wealthy, late nineteenth—cent  13. Relationship to Site: Moved Date east of CBD; located northeas  14. Bibliography	or Original Site of grounds to of 15. Informant urbrough Recorder  B&W 4×5s 35mm Neg	John Le x (describe ld George A. Tayl	avell, who reside etown High or/HHM PHOTO DATA	o operatential na School Date	ed a leighbor	1984
prominent individual. A good wealthy, late nineteenth—cent  13. Relationship to Site: Moved Date	or Original Site of grounds to of 15. Informant urbrough Recorder  B&W 4×5s 35mm Neg	John Lex (describe Ld George  A. Taylor  S DRWR RC	avell, who reside etown High or/HHM PHOTO DATA	operatential na School Date	ed a leighbor	rhood 1984
prominent individual. A good wealthy, late nineteenth-cent  13. Relationship to Site: Moved Date	or Original Site of grounds to of 15. Informant orbrough Recorder  B&W 4×5s 35mm Neg YEAR	John Le. x (describe ld Georg  A. Tayl  S DRWR RC	etown High  or/HHM  PHOTO DATA  OLL FRME  10 25	operatential na School Date	July ROLL F	1984
prominent individual. A good wealthy, late nineteenth-cent  13. Relationship to Site: Moved Date	or Original Site of grounds to of 15. Informant orbrough Recorder  B&W 4×5s 35mm Neg YEAR	John Le. x (describe ld Georg  A. Tayl  S DRWR RC	avell, who reside etown High or/HHM PHOTO DATA	operatential na School  Date Slides to	ed a leighbor	1984
prominent individual. A good wealthy, late nineteenth-cent  13. Relationship to Site: Moved Date east of CBD; located northeas  14. BibliographyTax rolls, Georgetown Historical Society files, Sca  DESIGNATIONS  TNRIS NoOld THC Code RTHL	or Original Site of grounds to of 15. Informant orbrough Recorder  B&W 4×5s 35mm Neg YEAR	John Le. x (describe ld Georg  A. Tayl  S DRWR RC	etown High  or/HHM  PHOTO DATA  OLL FRME  10 25	operatential na School Date	July ROLL F	1984
prominent individual. A good wealthy, late nineteenth—cent  13. Relationship to Site: Moved Date	or Original Site of grounds to of 15. Informant arbrough Recorder  B&W 4×5s 35mm Neg YEAR	John Le. x (describe ld Georg  A. Tayl  S DRWR RC	etown High  or/HHM  PHOTO DATA  OLL FRME  10 25	operate the school of scho	July ROLL F	1984
prominent individual. A good wealthy, late nineteenth—cent  13. Relationship to Site: Moved Date	or Original Site of grounds to of 15. Informant orbrough Recorder  B&W 4×5s 35mm Neg YEAR	John Le. x (describe ld Georg  A. Tayl  S DRWR RC	etown High  or/HHM  PHOTO DATA  OLL FRME  10 25	operate the school of scho	July ROLL F	1984
prominent individual. A good wealthy, late nineteenth—cent  13. Relationship to Site: Moved Date	or Original Site of grounds to of 15. Informant orbrough Recorder  B&W 4×5s 35mm Neg YEAR	John Lex (describe Ld George  A. Taylor  S  DRWR RC	avell, who reside etown High or/HHM  PHOTO DATA  OLL FRME  10 25  39 13	Date to to No.	July  ROLL F	1984
prominent individual. A good wealthy, late nineteenth—cent  13. Relationship to Site: Moved Date	or Original Site of grounds to of 15. Informant orbrough Recorder  B&W 4×5s 35mm Neg YEAR	John Lex (describe Ld George  A. Taylor  S  DRWR RC	avell, who reside etown High or/HHM  PHOTO DATA  OLL FRME  10 25  39 13	Date to to No.	July  ROLL F	1984
	or Original Site of grounds to of 15. Informant orbrough Recorder  B&W 4×5s 35mm Neg YEAR	John Lex (describe Ld George  A. Taylor  S  DRWR RC	avell, who reside etown High or/HHM  PHOTO DATA  OLL FRME  10 25  39 13	Date to to No.	July  ROLL F	1984
prominent individual. A good wealthy, late nineteenth-cent  13. Relationship to Site: Moved Date	or Original Site of grounds to of 15. Informant urbrough Recorder  B&W 4×5s 35mm Neg YEAR  UATION PAGE  ORY FORM—TEXAS HIS	John Le. x (describe ld Georg.  A. Tayl  STORICAL  0. 3097	avell, who reside etown High or/HHM  PHOTO DATA  OLL FRME 10 25 39 13  COMMISSION	Date  Slides  No.  N (rev.8-82)	July  ROLL F	1984 FRME 16
prominent individual. A good wealthy, late nineteenth—cent  13. Relationship to Site: Moved Date	or Original Site of grounds to of 15. Informant urbrough Recorder  B&W 4×5s 35mm Neg YEAR  UATION PAGE  ORY FORM—TEXAS HIS	John Le. x (describe ld Georg.  A. Tayl  STORICAL  0. 3097	avell, who reside etown High or/HHM  PHOTO DATA  OLL FRME 10 25 39 13  COMMISSION	Date  Slides  No.  N (rev.8-82)	July  ROLL F	1984 FRME 16

#10. Description (cont'd): entrance with transom on west elevation; one-story one-bay porch with shed roof on west elevation. Other noteworthy features include third-floor tower projecting above entry bay; tower with pyramidal roof with wood shingles and geometric shingled siding; band of medallions vertically bisecting roof. Bay projection on west end of north elevation, five-sided on ground floor and semi-circular on second floor, with imbricated shingle siding; 1/1 windows with art-glass frames; pent roof supported by small wooden brackets. Gable ends with barge boards and geometric shingle facing on each elevation; turned-wood bargeboard on north and south gable ends. One-story at north corner of east elevation. Outbuildings include two-story garage apartment on the east side of lot.

**United States Department of the Interior**National Park Service

# National Register of Historic Places Inventory—Nomination Form

For title use only
societies OEC 2 1985
data entered

Continuation sheet

Item number

Page

29

#12. Significance (cont'd): mercantile store on the square. Strategic location and massive scale makes it an important landmark in city.

WASO Form - 177 ("R" June 1984)

# UNITED STATES DEPARTMENT OF THE INTERIOR NATIONAL PARK SERVICE

#### NATIONAL REGISTER OF HISTORIC PLACES EVALUATION/RETURN SHEET

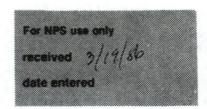
Substantive Review

Leavell, John, House (Continued of the Williamson County TEXAS  resubmission nomination by person or long owner objection appeal	ocal government		Working No. DEC 2 1985  Fed. Reg. Date: Date Due: 1/3/86 - 1/16/86  Action: ACCEPT	6
Substantive Review:	ample request	☐ appeal	NR decision	
Reviewer's comments: Non-	Duen Arne dechmal real	getowns nost pare land Peturs Levival · Returs	Recom./Criteria Reviewer Am Collelland Discipline Arch- Hist  Date //3/Slp.  see continuation sheet	
Nomination returned for:	technical corrections cited t substantive reasons discusse		A PARTY OF THE PROPERTY OF THE	
1. Name				-
2. Location				
3. Classification				
Category	Ownership Public Acquisition	Status Accessible	Present Use	
4. Owner of Property				orl.
5. Location of Legal Description	on		Age Basis and a second of the second	
6. Representation in Existing S	Surveys		and the second second second second	312
Has this property been determi		□ no		
7. Description				
good	deteriorated [ ruins [ unexposed	Check one unaltered altered	Check one original site moved date	_
Describe the present and origin	al (if known) physical appeara	ance		
summary paragraph completeness clarity alterations/integrity dates boundary selection			and the second	

8. Signifi	cance	
Period	Areas of Significance—Check and justify below	
Specific o	lates Builder/Architect	
	t of Significance (in one paragraph)	
	WALANE de Paren	
	paragraph	Monvell, In m. Touse (Rear ath m. 1) The Market
comp		e series de la companya de la compan
clarity	eable criteria	
	cation of areas checked	
	ng significance to the resource	
☐ conte		
	onship of integrity to significance	
	cation of exception	
other other		
		The state of the transfer of the state of th
	The state of the s	Supplied to the second
9. Major	Bibliographical References	the state of the state of the state of
10. Geog	graphical Data	
	of nominated property	
UTM Ref	gle name	
Verbal be	oundary description and justification How mu	in as "hat northwest corner is being.
	commenate	Tu 7.
11 Fare	n Dronovad Dv	
	n Prepared By	Service Control of the Control of th
	e Historic Preservation Officer Certification uated significance of this property within the state is:	
The evalu	dated significance of this property within the state is.	
	nationalstatelocal	
State His	toric Preservation Officer signature	
title	date	
13. Oth	er	
□ Mana		
☐ Maps ☐ Photo		
Othe		
Question	s concerning this nomination may be directed to	the second district the second section is a second section of the second section of the second section is a second section of the second section of the second section
		202
0:	Linda Mc Clelland Date	1/13/86 373-9544 Phone:
Signed	Date Date	Phone:

# **United States Department of the Interior**National Park Service

### National Register of Historic Places Inventory—Nomination Form



Continuation sheet

Item number

all

Page 28a

AMENDMENTS - FEBRUARY 1986

4. VERBAL BOUNDARY DESCRIPTION: Clamp Addition, Block A, Square lot 108 feet


wide by 108 feet deep at northwest corner

of block.

7. ARCHITECT/BUILDER: unknown.

# **United States Department of the Interior**National Park Service

## National Register of Historic Places Inventory—Nomination Form



Continuation sheet

Item number

Page

Multiple Resource Area Thematic Group

Nam	e Georgetown MRA	
Stat	e Williamson County,	TEXAS
Nom	nination/Type of Review	Date/Signature
21.	Hawnen, A. W., House	Entered in the Keeper Aclours Sym 42
		Attest
22.	Harper-Chesser House	Intered In the Keeper Selvres Syen 4/28
		Attest
23.	Hyer, Dr. Robert, House	Substantiva Review Keeper Juna McCollanding
		Attest
24.	Imhoff House	to the forest of the foreeper Alumbyen of
		Attest
25.	Ir <b>√</b> ine, George, House	Netional Register Keeper Selves Syen Ho
		Attest
26.	Johnson, J.J., Farm	Substantive Review Keeper Jana mcClelland
		Attest
27.	Lane-Riley House	The Grant Gogister of Keeper Allowy Syn 4/3
		Attest
28.	Leake, Will & Mary, House	Substantive Haview Keeper Juda McMelland
		Attest
29.	Love, Frank & Mellie,	Substantive Review Keeper Land In Welland
	House	Attest 4/59)
30.	Leavell, John, House	Keeper Lind In Clelland
		Attest 4/29/

# UNITED STATES DEPARTMENT OF THE INTERIOR NATIONAL PARK SERVICE

#### NATIONAL REGISTER OF HISTORIC PLACES EVALUATION/RETURN SHEET

	ouse (Georgetown MRA)		
Williamson County	<u>/</u>	ibstantive Review	The control of the co
TEXAS			Working No. 12/2/85
			Fed. Reg. Date: 02/3/87
			Date Due:5/3/86
M			Action: LACCEPT 4-29-86
resubmission	n or local government		RETURN
owner objection	n or local government		Federal Agency:
☐ appeal			( /
Substantive Review:	□ sample □ reque	est appeal	NR decision
Reviewer's comments:			
	TI	com. ndde	Recom./Criteria C+B Accept
	1 ld1 (	com. nace	Reviewer
			Discipline A. Hist
			Date 4/29/86
			see continuation sheet
Nomination returned for:	technical corrections cit		
1. Name			Barrier Barrier
2. Location			
3. Classification			
Category	Ownership Public Acquisition	Status Accessible	Present Use
Category  4. Owner of Property			Present Use
	Public Acquisition		Present Use
4. Owner of Property	Public Acquisition		Present Use
4. Owner of Property  5. Location of Legal Des	Public Acquisition  cription  sting Surveys	Accessible	Present Use
4. Owner of Property  5. Location of Legal Des	Public Acquisition  cription  sting Surveys	Accessible	Present Use
4. Owner of Property  5. Location of Legal Desi  6. Representation in Exist Has this property been desired.	Public Acquisition  cription  sting Surveys	Accessible	Present Use  Check one
4. Owner of Property  5. Location of Legal Desc.  6. Representation in Exist Has this property been description	Public Acquisition  cription  sting Surveys	Accessible  s	Check one  ☐ original site
4. Owner of Property  5. Location of Legal Desc.  6. Representation in Exist Has this property been description  Condition  excellent good	Public Acquisition  cription  sting Surveys termined eligible?	Accessible  s	Check one
4. Owner of Property  5. Location of Legal Desc.  6. Representation in Exist Has this property been description  Condition  excellent	Public Acquisition  cription  sting Surveys termined eligible?	Accessible  s	Check one  ☐ original site
4. Owner of Property  5. Location of Legal Desc.  6. Representation in Exist Has this property been description  Condition  excellent  good fair	Public Acquisition  cription  sting Surveys termined eligible?	Accessible  s	Check one  ☐ original site
4. Owner of Property  5. Location of Legal Desc.  6. Representation in Exist Has this property been desc.  7. Description  Condition  excellent  good fair  Describe the present and	Public Acquisition  cription  sting Surveys termined eligible?	Accessible  s	Check one  ☐ original site
4. Owner of Property  5. Location of Legal Desc.  6. Representation in Exist Has this property been desc.  7. Description  Condition  excellent  good fair  Describe the present and  summary paragraph completeness	Public Acquisition  cription  sting Surveys termined eligible?	Accessible  s	Check one  ☐ original site
4. Owner of Property  5. Location of Legal Desc.  6. Representation in Exist Has this property been description  Condition  excellent  good fair  Describe the present and  summary paragraph completeness clarity	Public Acquisition  cription  sting Surveys termined eligible?	Accessible  s	Check one  ☐ original site
4. Owner of Property  5. Location of Legal Desc.  6. Representation in Exist Has this property been description  Condition  excellent  good fair  Describe the present and  summary paragraph completeness clarity alterations/integrity	Public Acquisition  cription  sting Surveys termined eligible?	Accessible  s	Check one  ☐ original site
4. Owner of Property  5. Location of Legal Desc.  6. Representation in Exist Has this property been description  Condition  excellent  good fair  Describe the present and  summary paragraph completeness clarity	Public Acquisition  cription  sting Surveys termined eligible?	Accessible  s	Check one  ☐ original site

8. Signif	icance	and the sines arren	126 2 207	A CONTRACT OF A TOTAL
Period	Areas of Significance—Check and	justify below		
Specific Statemer	dates Builder/A et of Significance (in one paragraph)	Architect		
☐ comp	y	waived exiting	Q-C (PC	
☐ justif☐ relati☐ conte				
	onship of integrity to significance ication of exception			
9. Major	Bibliographical References			
10. Geo	graphical Data			
	of nominated property gle name ferences			
Verbal b	oundary description and justification			C (GRIPPE) 5
11. For	m Prepared By		all allege	
	e Historic Preservation Officer Certificated significance of this property w			wantely over a
	nationalstate	local		
State Hi	storic Preservation Officer signature			
title	date			The second and the se
13. Oth	er			
☐ Map	ographs			
Question	s concerning this nomination may b	e directed to	allega timester i ne para at la	en a della servicioni di esta.
Signed_		Date	Phone:	



"Historic Resources of Georgetown, Texas" Multiple-Resource Nomination; city limits and extraterritorial jurisdiction of Georgetown, Williamson County, Texas. Photo: David Moore, 1984; neg. with Texas Historical Commission, Austin.

Site No. 663, Leavell House, 803 College, camera looking northeast.

Photo 27 of 75

# Please refer to the map in the Multiple Property Cover Sheet for this property

Multiple Property Cover Sheet Reference Number:

64000843