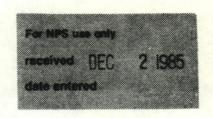
United States Department of the Interior National Park Service

National Register of Historic Places Inventory—Nomination Form

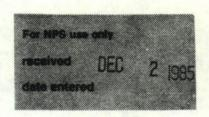


Continuation sneet	item number	411			rag	5 50	
TEXAS HISTORIC SITES INVENTORY	FORM TEXAS HIS	TORICA		MICCION	/may 0 0	01	
				MISSION	(rev.o-o.	2)	77 Phot
1. County Williamson WM City/Bural Georgetown GE		627 23	17-313)	Site N	01	77, Phot
		100	16	*			
2. Name George Irvine House	6. Date: Factual	100	00	Tandas	Est.		
Address 409 East University	7. Architect/Builde	rG	orge	irvine			
Panda and Danna Wadaha			Contrac	ctor	100	-	
3. Owner Randy and Donna Wright Address Same, Georgetown, 78626 4. Block/Lot Glasscock/Blk. 25/Lot p. 4	8. Style/Type		dont	1-1			
Address Same, Georgetown, 70020	9. Original Use _	res	dent	lal	100	-	
10. Description Two-story wood-frame dwell	Present Use _	res	dent.	181	deb .	anthor	
board siding; intersecting gable	rece with com	; exte	er tor	walis	MICH W	eather	
jigsawn bargeboards and carved b							
brick chimney; wood-sash double-							
11. Present Condition fair; rear and side a		LII 2/	LIBI	its; two), SIII	gre-do	100
12. Significance Primary area of signification	additions	+1120	and a	accedet:	ion uni	th a	200
prominent individual. A good ex							in
Georgetown. Retains much of its							111
Georgetown. Ketains much of its	s 1000 appearance	e and	Char	moetly	rocid	ontial	araa
13. Relationship to Site: Moved Date southeast of CBD; near First Met	or Original Site	(desc	ibe) _	and Old	Coord	encial	area
14. Bibliography Tax rolls, Georgetown	thouse charen	erthe	Sill	ure Cool	Georg	ecown	
Historical Society files	16. Pagesdar	D Mo	OFA/H	HM	Data	July 1	1984
mistorical Society Tites	16. Recorder	D. 110	01 6/11		_ Date	042)	
DESIGNATIONS			PH	OTO DATA			
TNRIS NoOld THC Code	B&W 4×5s.				lidos		
RTHL HABS (no.) TEX			10	0	ildes		-
NR: Individual Historic District		DRWR	ROLL	FRME		ROLL	FRME
Thematic Multiple-Resource			4	2	to		
NR File Name			29		to	29	18
Other					to		
Julier							
CONTINUIAT	TON DACE				NI.	2	of3
CONTINUAT	ION PAGE				IA	0	01
TEXAS LUCTORIO SITES INVENTORY	LEODM TEXAC LIE	TODIO		MUCCION	1 /2000 0 0	201	
TEXAS HISTORIC SITES INVENTORY	Y FORM - TEXAS HIS	STORICA	AL COM	MM122101	(rev.8-8	32)	
Wallenson W	M	20	07 21	2	0:4-		177
	5. USGS Quad No E UTM Pt. 14	162716	0/330	05/10	_ Site	NO	1//
Olly I I I I I I I I I I I I I I I I I I	UIM Pt. 14	02/10	bos -	2040			
2. Name George Irvine House	Acreage	Less t	nan o	ne acre			

#10. Description (cont'd): entrances; one-bay porch with shed roof on south elevation; brick supports. Other noteworthy features include three-sided one-story window bay on east elevation; broad frieze with jigsawn base; paired, compound brackets; paired windows in second story above window bay with decorative trim above windows; similar detailing on second floor of projecting ell on south elevation; molded window facings throughout; primary entrance on south elevation with transom; one-story addition on west and north elevations; one-story wing to west is, according to current owners, the original (pre-1886) house; lot overgrown.

United States Department of the Interior National Park Service

National Register of Historic Places Inventory—Nomination Form



Continuation sheet

Item number all

Page 51

CONTINUATION PA	CON	TIN	UAT	ION	PAGE
-----------------	-----	-----	-----	-----	------

No. __3 of ___3

TEXAS HISTORIC SITES INVENTORY FORM - TEXAS HISTORICAL COMMISSION (rev.8-82)

1. County Williamson	WM	5. USGS Quad No.	3097-313	Site No	177
City/Rural Georgetown	GE	UTM Pt.			
2. Name George Irvine House		Acreage			

#12. Significance (cont'd): lumberman George Irvine, a Scottish immigrant, for his own residence. George and Tom Irvine were owners and operators of the Irvine Brothers Lumber Co. in the early 1880s. It was the first planing mill in Georgetown. When his brother died in 1885, George Irvine operated the business until 1892, when he sold it to Moses Harell and Charles S. Belford. The company eventually became Belford Lumber Co.

#13. Relationship to Site (cont'd): High School (to east).

WASO Form - 177 ("R" June 1984)

UNITED STATES DEPARTMENT OF THE INTERIOR NATIONAL PARK SERVICE

NATIONAL REGISTER OF HISTORIC PLACES EVALUATION/RETURN SHEET

Irvine, George, Hou Williamson County TEXAS	se (Georgetown MR	(A)		End Dea Dates	DEC 2 1985
				Date Due:	186-116/86
				Action: A	CCEPT
resubmission nomination by person	or local government				ETURN 1-14-81
owner objection	Tot local government				EJECT
☐ appeal					
Substantive Review:	sample	request	appeal	☐ NR dec	cision
Reviewer's comments:					
				see continu	ation sheet
Nomination returned for:	technical correction				VACATORI, Ligit inflicational superiori and the superiorist bloom in the superiorist and the superiorist a
1. Name					To Malester y sales and taken A
2. Location			The same of		
3. Classification					
Category	Ownership Public Acquisition		Status Accessible	Present U	se
4. Owner of Property			2 972 56	r university sange of	a concurrence of the said
5. Location of Legal Desc	ription		is and in	100	
6. Representation in Exist	ting Surveys			1(B)(Y)(E)	ne for a contract to the
Has this property been det	termined eligible?	yes no			
7. Description					
Condition		Check one		Check on	
excellent	deteriorated	unalter unalter		origin origin	
good	ruins	altered		☐ move	d date
fair	unexposed				
Describe the present and o	original (if known) physic	al appearance			
summary paragraph					
completeness					
clarity					A STATE OF THE STA
alterations/integrity dates					
boundary selection					

8. Significance	
Period Areas of Significance—Check and justify below	
Specific dates Builder/Architect Statement of Significance (in one paragraph)	
summary paragraph	
completeness	Value near tillion
clarity 3 5 JdU	TAX TO
applicable criteria	
justification of areas checked	
☐ relating significance to the resource ☐ context	
relationship of integrity to significance	
igustification of exception	
other	
9. Major Bibliographical References	
10. Geographical Data	
Agreem of nominated property	
Acreage of nominated property Quadrangle name	
UTM References	
Werbal boundary description and justification What part an momenta ?	I how much it "hot 4" is being
Cumula ?	ou hour "
11. Form Prepared By	
12. State Historic Preservation Officer Certification	
The evaluated significance of this property within the state is:	
nationalstatelocal	
State Historic Preservation Officer signature	
title date	
13. Other	
☐ Maps ☐ Photographs	
Other	
Questions concerning this nomination may be directed to	and the same of
and the second s	
Alla Bre	164/86 Phone:
Signed Date	√/6 √/6 / Phone:

United States Department of the InteriorNational Park Service

National Register of Historic Places Inventory—Nomination Form

For NPS use only received 3/19/86 date entered

Continuation sheet

Item number

a11

Page 50a

AMENDMENTS - FEBRUARY 1986

4. VERBAL BOUNDARY DESCRIPTION: Glasscock Addition, Block 25, Lots 3, 4, 5, and south 10 feet of 2.

United States Department of the Interior National Park Service

National Register of Historic Places Inventory—Nomination Form

For NPS use only
received /2/2/85
date entered

Continuation sheet

Item number

Page

Multiple Resource Area Thematic Group


Nam		TEXAS	
Diat		_	
Nom	ination/Type of Review		Date/Signature
21.	Hawnen, A. W., House	Entered in the	Keeper Allows Byen 4
			Attest
22.	Harper-Chesser House	Entered in the Fatienal Register	Keeper Selvres yen 4/24
			Attest
23.	Hyer, Dr. Robert, House	Substantive Heview	Keeper Jula McColland My
			Attest
24.	Imhoff House	In burned in then National Register	foreeper Selmistyen 40
			Attest
25.	Ir V ine, George, House	Patered in the Metional Register	Keeper Selvres Byen 4/
			Attest
26.	Johnson, J.J., Farm	Substantive Review	Keeper Buda mc Clelland
			Attest
27.	Lane-Riley House	Patered in and	Keeper Alores Byon 4/3
		* ***	Attest
28.	Leake, Will & Mary, House	Substantive Havier	Keeper July he Mellard
			Attest
29.	Love, Frank & Mellie, House	Substantive Review	Keeper Lands hallelland
			Attest
30.	Leavell, John, House	and bentive Heview	Keeper Lind pollelland
			Attest 4/39/

UNITED STATES DEPARTMENT OF THE INTERIOR NATIONAL PARK SERVICE

NATIONAL REGISTER OF HISTORIC PLACES EVALUATION/RETURN SHEET

Irvine, George, House (Georgetown MRA)	
Williamson County TEXAS	/ / mmusic
TEAAS	Working No. 12/2/85
	Fed. Reg. Date: 2/3/87
	Date Due: 5/3/86
	Action: LACCEPT 4-29-86
resubmission	Entered in theRETURN
nomination by person or local government	Wational Register REJECT
owner objection appeal	Federal Agency:
Substantive Review: sample request	appeal NR decision
Reviewer's comments:	Lappear Livi decision
neviewel 5 comments.	
	Recom./Criteria
	Reviewer
	Discipline
	Date
	see continuation sheet
Nomination returned for: technical corrections cited below substantive reasons discussed below	
1. Name	
2. Location	
3. Classification	
Category Ownership Public Acquisition	Status Present Use Accessible
Public Acquisition	
Public Acquisition 4. Owner of Property	
Public Acquisition 4. Owner of Property 5. Location of Legal Description	Accessible
Public Acquisition 4. Owner of Property 5. Location of Legal Description 6. Representation in Existing Surveys	Accessible
Public Acquisition 4. Owner of Property 5. Location of Legal Description 6. Representation in Existing Surveys Has this property been determined eligible?	Accessible
Public Acquisition 4. Owner of Property 5. Location of Legal Description 6. Representation in Existing Surveys Has this property been determined eligible?	Check one
Public Acquisition 4. Owner of Property 5. Location of Legal Description 6. Representation in Existing Surveys Has this property been determined eligible? yes n 7. Description Condition Check one unalter unalter	Check one red original site
Public Acquisition 4. Owner of Property 5. Location of Legal Description 6. Representation in Existing Surveys Has this property been determined eligible? yes n 7. Description Condition	Check one red original site
Public Acquisition 4. Owner of Property 5. Location of Legal Description 6. Representation in Existing Surveys Has this property been determined eligible?	Check one red original site
Public Acquisition 4. Owner of Property 5. Location of Legal Description 6. Representation in Existing Surveys Has this property been determined eligible? yes n 7. Description Condition	Check one red original site
Public Acquisition 4. Owner of Property 5. Location of Legal Description 6. Representation in Existing Surveys Has this property been determined eligible?	Check one red original site
Public Acquisition 4. Owner of Property 5. Location of Legal Description 6. Representation in Existing Surveys Has this property been determined eligible?	Check one red original site
Public Acquisition 4. Owner of Property 5. Location of Legal Description 6. Representation in Existing Surveys Has this property been determined eligible?	Check one red original site
Public Acquisition 4. Owner of Property 5. Location of Legal Description 6. Representation in Existing Surveys Has this property been determined eligible?	Check one red original site

8. Significance	Sc Washing	Property Commencer (Commencer)	STATE MENT OF THE
Period Areas of Significance-	-Check and justify below		
Specific dates Statement of Significance (in one	Builder/Architect paragraph)		
summary paragraph completeness clarity applicable criteria			
justification of areas checked relating significance to the res context relationship of integrity to sig justification of exception other	edf ni bereins		
9. Major Bibliographical Referen	ces		
10. Geographical Data			
Acreage of nominated property		Her Esta Company (1965)	
Verbal boundary description and	justification		PROPERTY OF
11. Form Prepared By	192 V 18		and the second s
12. State Historic Preservation C The evaluated significance of this			and the second of the second o
national	statelocal		
State Historic Preservation Office	er signature		
title	ate		
13. Other			
☐ Maps ☐ Photographs ☐ Other			
Questions concerning this nomin	ation may be directed to	MAC TANKS MICHAEL CONTRACT TO TANK	wine transcendence of
Signed	Date	Phone:	



"Historic Resources of Georgetown, Texas" Multiple-Resource Nomination; city limits and extraterritorial jurisdiction of Georgetown, Williamson County, Texas. Photo: David Moore, 1984; neg. with Texas Historical Commission, Austin.

Site No. 177, Irvine House, 409 E. University, camera looking west.

Photo 46 of 75

DEC -2 1985



"Historic Resources of Georgetown, Texas" Multiple-Resource Nomination; city limits and extraterritorial jurisdiction of Georgetown, Williamson County, Texas. Photo: Original photographer unknown. Copy negative with the Georgetown Historical Society in Georgetown, Texas.

Site No. 177, Irvine House, 409 E. University, camera looking northwest, taken circa 1886.

Photo 47 of 75

Please refer to the map in the Multiple Property Cover Sheet for this property

Multiple Property Cover Sheet Reference Number:

64000843