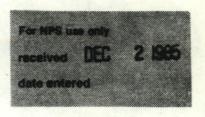
United States Department of the Interior National Park Service

National Register of Historic Places Inventory—Nomination Form



Continuation sheet	Item number	*				je 49	211
TEXAS HISTORIC SITES INVENTORY	FORM - TEXAS HIS	STORICAL	COMMI	SSION	(rev.8-8	2)	
1. County Williamson WM							74.Photo
City/Rural Georgetown GE	UTM Sector_	627-338	39				
2. Name St. John's Methodist Church		1906			Est.		
Address 301 E. University	7. Architect/Build	er C.	H. Pag	e of	Austi	n	
			Contractor		でかった。気	Yaka Ta	
Owner St. John's Church c/o Pastor	8. Style/ lype	GOTTIC	Keviva	11			
Address Charles Walton, 301 E.	9. Original Use	relig	gious	100	- 10		
Block/Lot Glasscock/Blk. 24/Lot p. 5	Present Use	relig	gious				The state of the s
. Description Stone church; exterior wal							
composition shingles; front elev							
primary double-door entrance wit							
with crenelated stone parapet at		ner: ste	eply p	oitche	ed pyr	amidal	
Present Condition <u>excellent</u>							
Significance Primary area of signific							
example of Gothic Revival archit	ecture in Coor	getown.	Desig	ned b	v Aus	tin	
architect C. H. Page who also de	esigned the Wil	liamson	County	Cour	thous	e (Sit	te
architect C. H. Page who also de B. Relationship to Site: Moved Date	esigned the Wil	liamson	County	Cour	thous	e (Sit	te
architect C. H. Page who also de	esigned the Wil	liamson	County	Cour	thous	e (Sit	te
architect C. H. Page who also de B. Relationship to Site: Moved Date borhood southeast of CBD 4. Ribliography Georgetown Historical Soci	or Original Site	liamson (Zuscrib	County De) mo	Cour stly	resid	se (Sit	te L neigh-
architect C. H. Page who also de B. Relationship to Site: Moved Date	or Original Site	liamson (Zuscrib	County De) mo	Cour stly	resid	se (Sit	te L neigh-
architect C. H. Page who also de B. Relationship to Site: Moved Date borhood southeast of CBD B. Ribliography Georgetown Historical Society files, A History of St. John's I	or Original Site	liamson (Zuscrib	County De) mo	Cour stly	resid	se (Sit	te L neigh-
architect C. H. Page who also de Relationship to Site: Moved Date borhood southeast of CBD Bibliography Georgetown Historical Society A History of St. John's I DESIGNATIONS Methodis	or Original Site iets Informant InitedRecorder st:Church	liamson (Xuscrib	ce/HHM	Cour Ostly	resid	se (Sit	l neigh-
architect C. H. Page who also de Relationship to Site: Moved Date	or Original Site ieth Informant InitedRecorder st:Church B&W 4×5s	Liamson (Euscrib	ce/HHM	Cour Ostly	resid	se (Sit	l neigh-
architect C. H. Page who also de Relationship to Site: Moved Date	or Original Site ieth Informant InitedRecorder st:Church B&W 4×5s 35mm Neg	D. Moor	County De) De) Te/HHM PHOTO	Cour Ostly	resid	se (Sit	Ly 1984
architect C. H. Page who also de Relationship to Site: Moved Date	or Original Site ieth Informant InitedRecorder st:Church B&W 4×5s 35mm Neg	Liamson (Euscrib	County De) mo	D DATA SI RME	resid Date	se (Sit	l neigh-
architect C. H. Page who also de Relationship to Site: Moved Date	or Original Site iety. Informant InitedRecorder st:Church B&W 4×5s 35mm Neg YEAR	D. Moor	County De) mo	D DATA SI RME 35	reside Date to	Se (Sitentia) Jul ROLL	Ly 1984
architect C. H. Page who also de Relationship to Site: Moved Date	or Original Site iety. Informant InitedRecorder st:Church B&W 4×5s 35mm Neg YEAR	D. Moor	County De) mo	D DATA SI RME	Date to to	se (Sit	Ly 1984
architect C. H. Page who also de B. Relationship to Site: Moved Date horhood southeast of CBD 4. Ribbiography Georgetown Historical Society files, A History of St. John's I DESIGNATIONS Methodis RIS No. Old THC Code RTHL HABS (no.) TEX Individual Historic District Thematic Multiple-Resource	or Original Site iety. Informant InitedRecorder st:Church B&W 4×5s 35mm Neg YEAR	D. Moor	County De) mo	D DATA SI RME 35	reside Date to	Se (Sitentia) Jul	Ly 1984
architect C. H. Page who also de B. Relationship to Site: Moved Date	or Original Site ieti Informant InitedRecorder st:Church B&W 4×5s 35mm Neg YEAR	D. Moor	County De) mo	D DATA SI RME 35	Date to to to	Se (Sitelentia) Jul ROLL 29	Ly 1984 FRME
architect C. H. Page who also de B. Relationship to Site: Moved Date	or Original Site ieti Informant InitedRecorder st:Church B&W 4×5s 35mm Neg YEAR	D. Moor	County De) mo	D DATA SI RME 35	Date to to to	Se (Sitelentia) Jul ROLL 29	Ly 1984
architect C. H. Page who also de B. Relationship to Site: Moved Date	or Original Site or Original Site iety. Informant InitedRecorder st :Church B&W 4×5s 35mm Neg YEAR	D. Moor	County De) mo	D DATA SI RME 35 8	Date to to to	Se (Sitelentia) Jul ROLL 29	Ly 1984 FRME
architect C. H. Page who also de B. Relationship to Site: Moved Date	or Original Site or Original Site iety. Informant InitedRecorder st :Church B&W 4×5s 35mm Neg YEAR	D. Moor	County De) mo	D DATA SI RME 35 8	Date to to to	Se (Sitelentia) Jul ROLL 29	Ly 1984 FRME
architect C. H. Page who also de B. Relationship to Site: Moved Date	or Original Site ieth Informant InitedRecorder St : Church B&W 4×5s 35mm Neg YEAR ION PAGE	D. Moor	County De) mo	D DATA SI RME 35 8	Date to to to	Se (Sitelentia) Jul ROLL 29	Ly 1984 FRME
architect C. H. Page who also de Relationship to Site: Moved Date	or Original Site ieth Informant InitedRecorder St. Church B&W 4×5s 35mm Neg YEAR ION PAGE FORM—TEXAS HIS	D. Moor	County De)	D DATA SI RME 35 8	Date to to to (rev.8-8	ROLL 29 0. 2	FRME 13
architect C. H. Page who also de B. Relationship to Site: Moved Date	or Original Site or Original Site ieth. Informant InitedRecorder st:Church B&W 4×5s 35mm Neg YEAR ION PAGE FORM—TEXAS HIS 5. USGS Quad N UTM Pt.	D. Moor	County De)	D DATA SI RME 35 8	Date to to to (rev.8-8	ROLL 29 0. 2	FRME 13 174

- #3. Owner address (cont'd): University, Georgetown, 78626
- #10. Description (cont'd): roof with metal finial capping tower; primary entrance with pointed-arch transom and stained glass; secondary entry on east elevation; all window openings with pointed-arch stone hood molds; windows with fixed stained-glass lights and pointed-arch transom; gable extensions on south, east, and west elevations; lancet window in each gable; beaded mortar work; metal tie rods. Outbuildings include modern brick education wing at rear of property.
- #12. Significance (cont'd): No. 417). Founded as early as 1871 by Swedish settlers near Union Hill, located about three miles south of Georgetown. In 1882 a frame church built at present day Westinghouse Rd. and FM 1460. This

WASO Form - 177 ("R" June 1984)

UNITED STATES DEPARTMENT OF THE INTERIOR NATIONAL PARK SERVICE

NATIONAL REGISTER OF HISTORIC PLACES EVALUATION/RETURN SHEET


Saint John's Methodist Church (Georgetown	
MRA)	DEC 9 MOS
Williamson County	Working No. DEC 2 1985
TEXAS	Fed. Reg. Date: Date Due: 4/3/86 - 1/16/86
	Date Due:
	Action:ACCEPTRETURN _ / 74-86
resubmission	RETURN_174-8%
nomination by person or local government owner objection	REJECT
appeal	Federal Agency:
appear	
Substantive Review: sample request appeal	☐ NR decision
Reviewer's comments:	
	Recom./Criteria
	Reviewer
	Discipline
	Date see continuation sheet
	see continuation sneet
Nomination returned for: technical corrections cited below substantive reasons discussed below	
1. Name	
2. Location	
3. Classification	
Category Ownership Status Public Acquisition Accessible	Present Use
4. Owner of Property	contains transport from the control of the control
5. Location of Legal Description	Line State Control of the Control of
6. Representation in Existing Surveys	Committee of the commit
Has this property been determined eligible? ☐ yes ☐ no	
7. Description	
Condition Check one	Check one
excellent deteriorated unaltered	original site
good ruins altered	moved date
a fair unexposed	
Describe the present and original (if known) physical appearance	
summary paragraph	
completeness	
☐ completeness ☐ clarity	
completeness clarity alterations/integrity	
☐ completeness ☐ clarity	

8. Significance			
Period Areas of Significance—Check a	and justify below		
Specific dates Builde Statement of Significance (in one paragraph	er/Architect		
summary paragraph completeness clarity applicable criteria justification of areas checked relating significance to the resource context relationship of integrity to significance justification of exception other	e		Tell cam County Alexander and County Alexa
	kañ		
9. Major Bibliographical References			
Acreage of nominated property Quadrangle name UTM References Verbal boundary description and justifica	ntion what part of	11 Bek 24/hot p.5	" is being nominated
11. Form Prepared By			
12. State Historic Preservation Officer Ce The evaluated significance of this propertnationalstate State Historic Preservation Officer signature	y within the state is:		responding to the property of the state of t
title date			
13. Other Maps Photographs Other Jecome Page Questions concerning this nomination ma	y be directed to	Contession from the contession of the contession	and ill tempto beadesises with illustration of the control of the
Signed OT Tyun	Date	1/14/86	Phone:

OMB No. 1024-0018 Expires 10-31-87

United States Department of the Interior National Park Service

National Register of Historic Places Inventory—Nomination Form



Continuation sheet

Item number all

Page 49a

AMENDMENTS - FEBRUARY 1986

4. VERBAL BOUNDARY DESCRIPTION: Glasscock Addition, Block 24, Lots 5 through 8.

12. SIGNIFICANCE, continued: facility was abandoned in 1906 when St. John's Church was built in Georgetown. Services were

held in Swedish until the late 1930s or early 1940s. An important landmark for the Swedish community of Georgetown and outlying areas.

United States Department of the Interior National Park Service

National Register of Historic Places Inventory—Nomination Form

For NPS use only
received / 2/2/8)
date entered

Continuation sheet

Item number

Page

Multiple Resource Area Thematic Group


	Nam State	e <u>Georgetown MRA</u>			
	State	Williamson County, T	EXAS		
	Nom	ination/Type of Review		1	Date/Signature
	41.	Patrick, Woodson & Margar House	et, Mariani	Keeper	Deland Sym 1/14/
	42.	Reedy, J.H., House	Entered in the	f Keeper	Allows Byen 4/291
				Attest	0
1	43.	Rouser House	Substantive Rev	lew Keeper	Finder McClelland 1/14/
				Attest	
	44.	Saint John's Methodist Church	Entered in the National Regist	Keeper	Delous Syun 4/29/
		ond on	412,112	Attest	
	45.	Saxon Motor Car Store	Substantive Ravi	Meeper Keeper	Franka Mc Clelland U/r,
				Attest	
	46.	Sansom-Schmalenbeck House	THE AMERICAN THE MINES.	*Keeper	Delous Byen 114/
			Sational Meiste	Attest	
	47.	Stone, Robert and Lula, House	Entered in the	of Keeper	Allow Byen 1/14/8
		nouse	National Rogis	Attest	4
6	48.	Sillure, A.W., House	Substantive Rev	Keeper	Listo Milland
	10.	bilitie, A.W., house	and history and to be desired the second		1/29/84
				Attest	
	49.	Taylor-Cooper House	Bavoiroff I'm Why	Keeper	Selmes Byen 1/14/84
			Tational Register	Attest	
	50.	Vaden, W.C. and Kate,	Entered In 1822 National Resign	Keeper	Selver Byen 409
		House		Attact	

UNITED STATES DEPARTMENT OF THE INTERIOR NATIONAL PARK SERVICE

NATIONAL REGISTER OF HISTORIC PLACES EVALUATION/RETURN SHEET

Saint John's Metho	odist Church			
(Georgetown MRA) Willimason County				
TEXAS				Working No. 12/2/35
				Fed. Reg. Date: 2/3/87
				Date Due:5/3/86
5				Action: LACCEPT 4-29-86
resubmission			Entered in the	RETURN
nomination by person of	or local government		National Regim	1120201
owner objection			Management	Federal Agency:
☐ appeal				
Substantive Review:	sample	request	appeal	☐ NR decision
Reviewer's comments:				
				Recom./Criteria
				Reviewer
				Discipline
				Date
				see continuation sheet
Nomination returned for: _	technical corre substantive rea		ow .	Welburney Miner I was a second of a second
1. Name				and the latest and the latest and the
2. Location				
3. Classification				
Category	Ownership Public Acquisitio	n	Status Accessible	Present Use
4. Owner of Property			(e) e) promised	nime analogous longuages son to be under
5. Location of Legal Descri	iption		Sec. 1	
6. Representation in Existing	ng Surveys			aterystas betterbe entry a state of a
Has this property been deter	rmined eligible?	□ yes □	no	
	rmined eligible?	☐ yes ☐	no	
Has this property been determined	rmined eligible?	Check	one	Check one
Has this property been determined. Description	rmined eligible?	Check	one altered	original site
Has this property been determined. 7. Description Condition excellent good	deteriorated ruins	Check	one altered	
Has this property been determined. 7. Description Condition excellent	deteriorated	Check	one altered	original site
Has this property been determined. 7. Description Condition excellent good	deteriorated ruins unexposed	Check	one altered	original site
Has this property been determined. 7. Description Condition excellent good fair Describe the present and original contents.	deteriorated ruins unexposed	Check	one altered	original site
Has this property been deter 7. Description Condition excellent good fair Describe the present and ori	deteriorated ruins unexposed	Check	one altered	original site
Has this property been determined. 7. Description Condition excellent good fair Describe the present and ord summary paragraph completeness	deteriorated ruins unexposed	Check	one altered	original site
Has this property been determined. 7. Description Condition excellent good fair Describe the present and ori summary paragraph completeness clarity	deteriorated ruins unexposed	Check	one altered	original site
Has this property been deter 7. Description Condition excellent good fair Describe the present and ori summary paragraph completeness clarity alterations/integrity	deteriorated ruins unexposed	Check	one altered	original site
Has this property been determined. 7. Description Condition excellent good fair Describe the present and ori summary paragraph completeness clarity	deteriorated ruins unexposed	Check	one altered	original site

8. Signifi	cance	A. Tanten Watanie	inter the
Period	Areas of Significance—Check and	justify below	
Specific of Statemen	lates Builder// t of Significance (in one paragraph)		
comp clarity applic justifi relatio	cable criteria cation of areas checked ng significance to the resource xt conship of integrity to significance ication of exception	Adr of bereing a serious	
9. Major	Bibliographical References		
10. Geo	graphical Data		
	of nominated property gle name ferences		The Continue of the Continue o
Verbal b	oundary description and justificatio	n	
11. For	n Prepared By		
	e Historic Preservation Officer Certi uated significance of this property v		
	nationalstate	local	
State His	storic Preservation Officer signature		
title	date		
13. Oth			
☐ Maps ☐ Phot ☐ Othe	ographs		Arragement Surfaces S
Question	s concerning this nomination may b	pe directed to	strong transport from the art the part of the contract of the
Signed_		Date	Phone:



"Historic Resources of Georgetown, Texas" Multiple-Resource Nomination; city limits and extraterritorial jurisdiction of Georgetown, Williamson County, Texas. Photo: David Moore, 1984; neg. with Texas Historical Commission, Austin.

Site No. 174, St. John's Methodist Church, 301 E.
University, camera looking northeast.

Photo 45 of 75

Please refer to the map in the Multiple Property Cover Sheet for this property

Multiple Property Cover Sheet Reference Number:

64000843