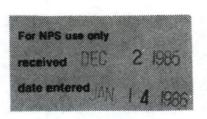
1.7

United States Department of the Interior National Park Service

National Register of Historic Places Inventory—Nomination Form



TEXAS HISTORIC SITES INVENTORY	FORM — TEXAS HI	STORICAL	COMN	AISSION	(rev.8-8	32)	
1. County Williamson WM					-	-	722 Ph
City/Rural Georgetown GE	UTM Sector_						43
2. Name House							
Address 907 Pine	7. Architect/Build	der					
3. Owner	8. Style/Type _	vernaci	lar:	L plan	n with	inte	gral rea
Address 1800 W. 6th, Austin, Texas 78	8703 Original Use	resid	lentia	al			e.
4. Block/Lot Div C pt Outlot 5 .32 acre	Present Use	resid	lentia	al			
10. Description One-story wood-frame dwell:	ing with modif	ied L pl	lan;	exteri	or wa	lls wi	th
weatherboard siding; hip roof wi	th composition	shingle	es; f	ront e	levat	ion fa	ces
west; wood-sash double-hung wind	ows with 4/4 1	ights; s	single	e-door	entra	ance:	
four-bay porch with shed roof ac	ross south and	west el	levat	ions;	box s	upport	S.
11. Present Condition good			-				
12. Significance Primary area of signification	ance: archite	ecture.	An e	xcelle	nt exa	ample	of an
L-plan house with a rounded from	t-bay projecti	on. A c	commo	n house	e typ	e in	
							01100
Georgetown during the late ninet	eenth century	but rare	toda	ay. S	Imila	LOI	ouse
13. Relationship to Site: Moved Date	or Original Site 3	x (describ	e)	reside	ntial	neigh	borhood
13. Relationship to Site: Moved Dateeast of CBD; mostly turn-of-the-	or Original Site : century dwelli	x (describ	e)	reside	ntial	neigh	borhood
13. Relationship to Site: Moved Dateeast of CBD; mostly turn-of-the-of-t	or Original Site : century dwelli 15. Informant	x (describ	e)	reside	ntial	neigh	borhood
13. Relationship to Site: Moved Dateeast of CBD; mostly turn-of-the-east of Sanborn Maps	or Original Site : century dwelli 15. Informant	x (describ	by.	reside:	Date	neigh	borhood
13. Relationship to Site: Moved Dateeast of CBD; mostly turn-of-the-of-t	or Original Site : century dwelli 15. Informant	x (describ	by.	reside	Date	neigh	borhood
13. Relationship to Site: Moved Date	or Original Site : century dwelli 15. Informant 16. Recorder	x (describ ings near	be)	HM OTO DATA	_ Date	neigh	borhood
13. Relationship to Site: Moved Dateeast of CBD; mostly turn-of-the-east of CBD; mostl	or Original Site : century dwelli 15. Informant 16. Recorder B&W 4×5	x (describ ings near A. Tayl	be)	HM OTO DATA	_ Date	neigh	borhood
13. Relationship to Site: Moved Date	or Original Site : century dwelli 15. Informant 16. Recorder B&W 4×5	x (describ ings near A. Tayl	be)	HM OTO DATA	_ Date	neigh	ly 1984
13. Relationship to Site: Moved Date	or Original Site : century dwelli 15. Informant 16. Recorder B&W 4×5 35mm Ne	x (describ ings near A. Tayl	be)	HM DTO DATA	_ Date	neighJu	ly 1984
13. Relationship to Site: Moved Date	or Original Site century dwelli 15. Informant 16. Recorder B&W 4×5 35mm Ne YEAR	x (describ ings near A. Tayl	PHC	HM OTO DATA FRME	Date	neighJu	ly 1984
13. Relationship to Site: Moved Dateeast of CBD; mostly turn-of-the-1 14. BibliographySanborn Maps DESIGNATIONS TNRIS NoOld THC Code RTHL	or Original Site century dwelli 15. Informant 16. Recorder B&W 4×5 35mm Ne YEAR	x (describ ings near A. Tayl	PHC	HM OTO DATA FRME 31	Date lides	Ju	ly 1984 FRME
13. Relationship to Site: Moved Dateeast of CBD; mostly turn-of-the-1 14. BibliographySanborn Maps DESIGNATIONS TNRIS NoOld THC Code RTHL	or Original Site century dwelli 15. Informant 16. Recorder B&W 4×5 35mm Ne YEAR	x (describ ings near A. Tayl	PHC	HM OTO DATA FRME 31	Date	Ju	ly 1984 FRME
13. Relationship to Site: Moved Dateeast of CBD; mostly turn-of-the-1 14. BibliographySanborn Maps DESIGNATIONS TNRIS NoOld THC Code RTHL	or Original Site : century dwelli 15. Informant 16. Recorder B&W 4×5 35mm Ne YEAR	x (describ ings near A. Tayl	PHC	HM OTO DATA FRME 31	Date	ROLL 30	ly 1984 FRME
13. Relationship to Site: Moved Date	or Original Site : century dwelli 15. Informant 16. Recorder B&W 4×5 35mm Ne YEAR	x (describ ings near A. Tayl	PHC	HM OTO DATA FRME 31	Date	ROLL 30	FRME 26
13. Relationship to Site: Moved Date	or Original Site : century dwelli 15. Informant 16. Recorder B&W 4×5 35mm Ne	A. Taylos DRWR R	PHC	HM OTO DATA FRME 31 23	Date	ROLL 30	FRME 26
13. Relationship to Site: Moved Date	or Original Site : century dwelli 15. Informant 16. Recorder B&W 4×5 35mm Ne YEAR ON PAGE FORM—TEXAS H	A. Taylos DRWR R	PHO	HM OTO DATA S FRME 31 23	Date lides to to to to V	ROLL 30	FRME 26
13. Relationship to Site: Moved Dateeast of CBD; mostly turn-of-the-file 14. BibliographySanborn Maps DESIGNATIONS NRIS NoOld THC Code RTHL	or Original Site : century dwelli 15. Informant 16. Recorder B&W 4×5 35mm Ne YEAR ON PAGE FORM—TEXAS H	A. Taylos DRWR R DRWR R	PHO	HM OTO DATA S FRME 31 23	Date lides to to to to V	ROLL 30	FRME 26
13. Relationship to Site: Moved Date	or Original Site : century dwelli 15. Informant 16. Recorder B&W 4×5 35mm Ne YEAR ON PAGE FORM—TEXAS H 5. USGS Quad I	A. Taylos DRWR R DRWR R	PHO	HM OTO DATA S FRME 31 23	Date lides to to to to V	ROLL 30	FRME 26

211

#10. Description (cont'd): Other noteworthy features include semicircular bay with conical roof projects at northwest corner; imbricated shingle siding; porch roof supported by posts and simple jigsawn brackets; south end of house with angled corners and windows; main entrance with carved wood detailing and etched-glass light.

#12. Significance: at 1202 E. 15th (Site 252).

United States Department of the InteriorNational Park Service

National Register of Historic Places Inventory—Nomination Form

For NPS use only received / 2/2/33

Continuation sheet

Item number

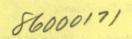
Page

Multiple Resource Area Thematic Group

Stat	e Williamson County,	TEXAS		
Nom	nination/Type of Review	and the same	1	Date/Signature
11.	Easley, Ş. A., House	istical In Mariana	Keeper	Allow Byen 4/29
			Attest	
12.	Daughtrey, E. M., House	Entered In the	Keeper	Selous Byen 4/29
			Attest	
13.	First Methodist Church	Substantive Revi	W Keeper	Junda McClelland 6/6-
			Attest	
14.	Fowler, D.D., House	Substantive Review	Keeper	Landa M. Wellend 4
			Attest	
15.	Grace Episcopal Church	Substantive Bayl	Keeper Keeper	Landa he Olellandy
			Attest	/
16.	Harris, E.M., House	Entraced in the National Register	fKeeper	Alous Byen 1/14/
			Attest	
17.	Harrell, Momes, House	Invoced In Ma	Reeper	Selver Byen 1/141
			Attest	7
18.	House at 214 W. Universit	y Substantive Rev	Keeper	Find on Mellard
			Attest	11-11
19.	House at 907 Pine	Entered in the	Keeper	Alones oferto
		National Register	Attest	
20.	House at 801 West	and in the	JoKeeper (Selon Byen 1/14/86
	En t	ered in the Femal Beginter	Attest	

WASO Form - 177 ("R" June 1984)


UNITED STATES DEPARTMENT OF THE INTERIOR NATIONAL PARK SERVICE



NATIONAL REGISTER OF HISTORIC PLACES EVALUATION/RETURN SHEET

House at 907 Pine (Georgetown MR	<u>A)</u>			
Williamson County TEXAS				Working No	
TEXAS				Fed. Reg. Date: 2/3/87	a Fi
				Date Due: 1/3/86 - 1/16/86	
			Entan	Action:ACCEPT	6
resubmission nomination by person	or local government		Entered in	RETURNRETURN	85
owner objection	or local government			REJECT	
☐ appeal				The state of the s	to [7]
Substantive Review:	sample	request	appeal	☐ NR decision	
Reviewer's comments:					
				Recom./Criteria	
				Reviewer	
				Discipline	
				see continuation sheet	01
Nomination returned for:	technical corre		w		
1. Name				Belleting to the continues of the state of	
2. Location					
3. Classification	Silver and the second s				
Category	Ownership Public Acquisiti	on	Status Accessible	Present Use	
4. Owner of Property			Transference of		9.61
5. Location of Legal Descri	ription				
6. Representation in Exist	ing Surveys			and me a substitute of the sub	1942.
Has this property been det	ermined eligible?	☐ yes ☐	no		
7. Description					
Condition		Check o		Check one	
excellent	deteriorated	una		original site	
good	ruins	alte	red	moved date	
fair	unexposed				
Describe the present and o	riginal (if known) ph	ysical appearance			
summary paragraph					
completeness					
clarity					
alterations/integrity dates					
boundary selection					

8. Signific	cance		
Period	Areas of Significance—Check and ju	ustify below	
Specific d	ates Builder/Ar of Significance (in one paragraph)	chitect	
compl clarity applica justifica relatin contex	able criteria cation of areas checked g significance to the resource	our al baneral	Roders of 90 and Considered (in the second of the second o
9. Major	Bibliographical References		
Acreage o Quadrang UTM Refe			
Verbal bo	undary description and justification		
	Prepared By		
	Historic Preservation Officer Certificated significance of this property wit		
State Hist	toric Preservation Officer signature	Iocal	
title	date		
13. Othe	graphs	directed to	Manage Care Company of the Section o
Signed		Date	Phone:



"Historic Resources of Georgetown, Texas" Multiple-Resource Nomination; city limits and extraterritorial jurisdiction of Georgetown, Williamson County, Texas. Photo: David Moore, 1984; neg. with Texas Historical Commission, Austin.

Site No. 722, House, 907 Pine, camera looking east. Photo 43 of 75

Please refer to the map in the Multiple Property Cover Sheet for this property

Multiple Property Cover Sheet Reference Number: 64000843