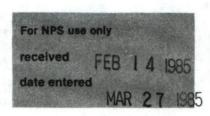
United States Department of the InteriorNational Park Service

National Register of Historic Places Inventory—Nomination Form



Continuation sheet

Item number

a11

Page 4

Site No. 4

Photo Nos. 8 and 9

Name: D. M. Angle House

Owner of Property: Joe W. Potter

Location: 800 Beltline

Address of Owner: P.O. Box 390

Cedar Hill, Texas 75104

BRIEF PHYSICAL DESCRIPTION:

The Angle/Potter House is a one-story wood-frame building finished in novelty siding. Its cross plan is emphasized by a wraparound porch on the east wing; the original north-west and southwest porches have been enclosed, and the latter is a screened porch. The roofline is defined by the intersecting gables. The walls of the north and south wings are finished with wide cornerboards topped by crude pilasters. The two-over-two single-hung sash windows are headed with simple drip molds. The gables of the house are finished with fish-scale shingles and bargeboard; the east gable features a single-pane diamond window. The turned porch columns are bracketed with turned spindles.

Architectural Style: Victorian-era

Date of Construction: 1895

STATEMENT OF SIGNIFICANCE:

Little is known about the first owners of this house. Its historic name is derived from its later occupants, who were prominent Cedar Hill merchants. The house was purchased in 1909 by D. M. Angle and sold to Nina Potter in 1934. D. M. Angle farmed and operated a general merchandise store on the square in the early 1900s and again between 1922 and 1929. Frank Potter and his wife Nina operated a grocery store at various locations around the square in the early twentieth century. The house is architecturally significant as the most elaborate Victorian-era cottage in the city.

Acreage: Less than one acre

Verbal Boundary Description: Block 29

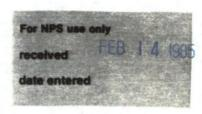
(City Lot and Block Number)

U.S.G.S. Quadrangle: Cedar Hill, Texas

UTM Coordinates: 14 691630 3607440

United States Department of the InteriorNational Park Service

National Register of Historic Places Inventory—Nomination Form



Continuation sheet

Item number

Page

Multiple Resource Area Thematic Group dnr-11

Name <u>Cedar Hill Te</u> State <u>Dallas Coun</u>			7	
		_	Com	7/10/85
Nomination/Type of Review		1.	Date/Signature	
1. Roberts, Dr. Rufu	s A., House	Entered in the	Tw Keeper	DelvresByer 3/27/2
		National Register	Attest	
2. Bryant, Jr., Will	iam, House	ためのひとコイ ニュー・	Keeper	Helous Byen 3/27/8.
		Exhibited hear	Attest	
3. Hawkes, Z. T. (Ti	p), House	Entered in the National Register	Keeper	Delous Byen 3/27/
		Ma biointa and	Attest	
4. Angle, D. M., Hou	SE	tered in the	Keeper	Helous Byen 3/27/8
			Attest	
5. Straus House	Sul	stantive Waview	Keeper	Vinda Malland 3/12
			Attest	
ñ.			Keeper	<u> </u>
			Attest	
7.			Keeper	
			Attest	and the second
8.			Keeper	
			Attest	
9.			Keeper	. 1
			Attest	3)
10			Keeper	
10.				
			Attest	

WASO Form - 177 ("R" June 1984)

UNITED STATES DEPARTMENT OF THE INTERIOR NATIONAL PARK SERVICE

NATIONAL REGISTER OF HISTORIC PLACES EVALUATION/RETURN SHEET

Angle, D. M., House (Cedar Hill Texas MRA)		FFD 1.
Dallas County TEXAS		FEB J 4 1985
IEAAS		Working No
		Ped. Reg. Date: 2488 Date Due: 3/14/85 - 3/3/85
resubmission	Entered in t	DETUDN
nomination by person or local government	Mational Reg	AsterREJECT
owner objection		Federal Agency:
appeal		out the months to refer unique
Substantive Review: sample request	appeal	☐ NR decision
Reviewer's comments:	арреат	IN decision
neviewer's comments.		
		Recom./Criteria
		Reviewer
		Discipline
		Date
		see continuation sheet
Nomination returned for:technical corrections cited below		
substantive reasons discussed by	pelow	
1. Name		
2. Location		apartina teris e son cer guaransi, rationa
3. Classification		
Category Ownership	Status	Present Use
Public Acquisition	Accessible	
4. Owner of Property	go: The sale of all of the	USB TO THE STATE OF THE TRANSPORT OF THE STATE OF THE STA
5. Location of Legal Description	incal 1	erore to a tenorena tradition
6. Representation in Existing Surveys		
Has this property been determined eligible?	□ no	
7. Description		10 10 10 10 10 10 10 10 10 10 10 10 10 1
Condition Che	ck one	Check one
— oncoment	unaltered	original site
	altered	moved date
☐ fair ☐ unexposed		
Describe the present and original (if known) physical appearance	e	
summary paragraph		
completeness		
clarity		
alterations/integrity		
dates		
boundary selection		
· · · · · · · · · · · · · · · · · · ·	the chit comment forms are a to	

8. Signific	cance		
Period	Areas of Significance—Check and justify belo	CISTER OF HERE	EB TAMBUTAN
Specific d			
Statement	of Significance (in one paragraph)		Angle, D. M., House (Cedar, Mill fer, seMHA)
summ	ary paragraph		Dailes County
ompl	eteness		PART
Clarity			
	able criteria cation of areas checked		
	ng significance to the resource		
onte:	d .		
	onship of integrity to significance		
☐ justifi☐ other	cation of exception		
□ otner			tupnill empeting the twenter and
	The average		
9. Major	Bibliographical References		
10. Geog	raphical Data		
Acreage o	of nominated property		
	le name		
UTM Ref			
Verhal ho	oundary description and justification		Total Control of the
70.00.0			
11 Form	n Prepared By	in enter I	C. 1900.
	Historic Preservation Officer Certification	· Stacepa	nouskam o's lidan
	lated significance of this property within the st	ate is:	When it shes
	nationalstatelo	cal	nooninted ises, to release 1
State His	toric Preservation Officer signature		
title	date		
13. Othe	er same same	the sound	Condition
☐ Maps			
☐ Photo			
Other			
Question	s concerning this nomination may be directed t	1900 april 1	
Question	s concerning this normilation may be directed t		House of vierning of
0		Deta	Phane
Signed_		Date	Phone:




Historic Resources of Cedar Hill Cedar Hill, Dallas County, Texas

Site No. 4, D.M. Angle House 800 Beltline

Photo by Andy Reisberg, November 1983, neg on file with Andy Reisberg, Flying Horse Photography, Dallas

East facade camera facing west

photo 8 of 11



Historic Resources of Cedar Hill Cedar Hill, Dallas County, Texas

Site No. 4, D.M. Angle House 800 Beltline

Photo by Andy Reisberg, November 1983, neg on file with Andy Reisberg, Flying Horse Photography, Dallas

Southeast oblique camera facing northwest

photo 9 of 11

Please refer to the map in the Multiple Property Cover Sheet for this property

Multiple Property Cover Sheet Reference Number:

64000832